

## Design Public Hearing

State Road (S.R.) 388 from east of Burnt Mill Creek to S.R. 77, Bay County

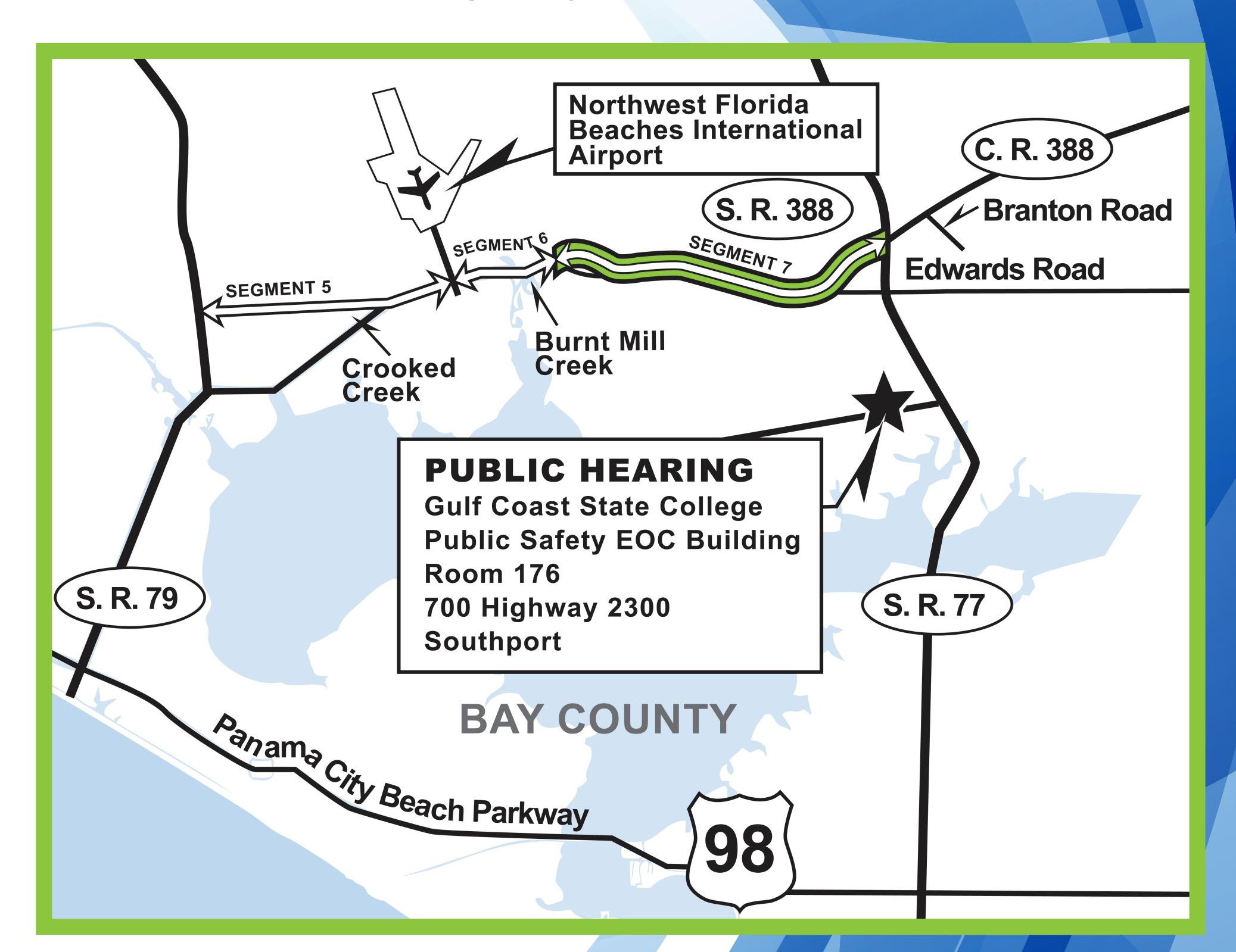
## Thursday, May 25, 2017

5:30 p.m. – 6:30 p.m. CDT: PUBLIC HEARING

6 p.m. CDT: FORMAL PRESENTATION FOLLOWED

BY PUBLIC COMMENTS

Gulf Coast State College Public Safety EOC Building, Room 176
700 Highway 2300, Southport



Financial Project Identification Number: 424464-7-32-01

### Design Public Hearing

State Road (S.R.) 333 from east of Burnt Mill Creek to S.R. 77, Bay County

Thursday, May 25, 2017
5:30 p.m. - 6:30 p.m. CDT: PUBLIC HEARING
6 p.m. CDT: FORMAL PRESENTATION FOLLOWED
BY PUBLIC COMMENTS

**Gulf Coast State College Public Safety EOC Building, Room 176 700 Highway 2300, Southport** 



### MEETING INFORMATION

During the informal portion of the hearing, Florida Department of Transportation (FDOT) representatives will be available to discuss the project, answer questions, and receive your comments. A court reporter will also be available to receive your comments.

### PROJECT INFORMATION

The intent of this project is to widen and realign approximately six miles of S.R. 388 from east of Burnt Mill Creek to S.R. 77. The existing two-lane roadway will be reconstructed as a four-lane divided roadway and will include a twelve foot shared-use path along the south side of the roadway. The eastern 1.5 miles of the project will realign S.R. 388 northward to intersect with S.R. 77 at County Road (C.R.) 388 and a cul-de-sac will be constructed on existing S.R. 388 approximately one mile west of the existing S.R. 388 intersection at S.R. 77 and Edwards Road. Right-of-way and construction are not funded in the current FDOT Five-Year Work Program.

### Northwest Florida Beaches International C. R. 388 (S. R. 388) **Branton Road Edwards Road** SEGMENT 5 Burnt Mill Crooked Creek **PUBLIC HEARING Gulf Coast State College Public Safety EOC Building Room 176** S. R. 79 S. R. 77 700 Highway 2300 Southport Panama City Beach Parkway **BAY COUNTY**

Financial Project Identification Number: 424464-7-32-01

### SHARE YOUR COMMENTS

Those wishing to comment may do so in one of the following ways:

- ► Complete a "Speaker Card" available at the sign-in table and make an oral statement at the microphone during the formal portion of the hearing.
- Make an oral statement to the court reporter during the informal portion of the hearing.
- ▶ Email your comments to Jon McClain, P.E., FDOT Project Manager, via email imcclain@hntb.com.
- ➤ Complete a comment form (or compose a letter) and drop it in the comment box during the hearing or mail your written comments to the address below:

Jon McClain, P.E., FDOT Project Manager

777 Main Street, Building A, Chipley, Florida 32428

All comments must be postmarked no later than Monday, June 5, 2017, to become part of the official hearing record.

The Florida Department of Transportation does not discriminate on the basis of race, color, national origin, age, sex, religion, disability, or family status. For questions or concerns, contact John Smith, District Three Title VI Coordinator, 1074 Highway 90, Chipley, Florida 32428, toll-free at (888) 638-0250, extension 1520, or via email john.smith@dot.state.fl.us.

### For More Information

Should you have questions regarding the project or the hearing, please contact:

### Jon McClain, P.E.

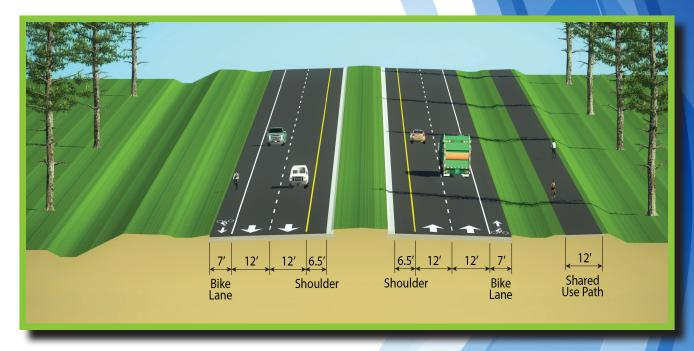
FDOT Project Manager Phone: (850) 415-9020 Email: jmcclain@hntb.com

### **Ian Satter**

District Three Public Information Director Phone: Toll-free (888) 638-0250, extension 1205

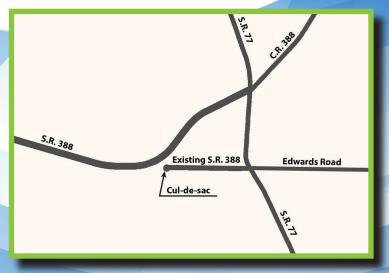
Email: ian.satter@dot.state.fl.us





### **Roadway Typical Section:**

- 12 foot travel lanes
- Bike lanes
- 12 foot shared-use path on the south







**Existing S.R. 388** 





**Design Public Hearing** 

State Road (S.R.) 393 from east of Burnt MIII Greek to S.R. 777, Bay County

Thursday, May 25, 2017 5:30 p.m. - 6:30 p.m. CDT: PUBLIC HEARING

6 p.m. CDT: FORMAL PRESENTATION FOLLOWED BY PUBLIC COMMENTS

Gulf Coast State College Public Safety EOC Building, Room 176

700 Highway 2300, Southport

### MEETING INFORMATION

During the informal portion of the hearing, Florida Department of Transportation (FDOT) representatives will be available to discuss the project, answer questions, and receive your comments. A court reporter will also be available to receive your comments. During the formal portion of the hearing, FDOT will make a formal presentation at 6 p.m. which will be followed by public comments.

### PROJECT INFORMATION

The intent of this project is to widen and realign approximately six miles of S.R. 388 from east of Burnt Mill Creek to S.R. 77. The existing two-lane roadway will be reconstructed as a four-lane divided roadway and will include a twelve foot shared-use path along the south side of the roadway. Right-of-way and construction are not funded in the current FDOT Five-Year Work Program.

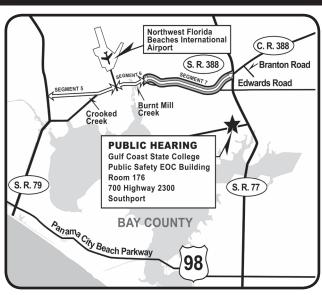
### SHARE YOUR COMMENTS

Those wishing to comment may do so in one of the following ways:

- Complete a "Speaker Card" available at the sign-in table and make an oral statement at the microphone during the formal portion of the hearing.
- ▶ Make an oral statement to the court reporter during the informal portion of the hearing.
- Email your comments to Jon McClain, P.E., FDOT Project Manager, via email jmcclain@hntb.com.
- ➤ Complete a comment form (or compose a letter) and drop it in the comment box during the hearing or mail your written comments to the address below:

Jon McClain, P.E., FDOT Project Manager 777 Main Street, Building A, Chipley, Florida 32428

All comments must be postmarked no later than Monday, June 5, 2017, to become part of the official hearing record.



Financial Project Identification Number: 424464-7-32-01

### For More Information

Should you have questions regarding the project or the hearing, please contact:

### Jon McClain, P.E.

FDOT Project Manager Phone: (850) 415-9020 Email: jmcclain@hntb.com

### **Ian Satter**

District Three Public Information Director Phone: Toll-free (888) 638-0250, extension 1205

Email: ian.satter@dot.state.fl.us



Follow Us On Twitter @MyFDOT\_NWFL



Like Us On Facebook www.facebook.com/MyFDOTNWFL

The Florida Department of Transportation does not discriminate on the basis of race, color, national origin, age, sex, religion, disability, or family status. For questions or concerns, contact John Smith, District Three Title VI Coordinator, 1074 Highway 90, Chipley, Florida 32428, toll-free at (888) 638-0250, extension 1520, or via email john.smith@dot.state.fl.us. Persons who require special accommodations under the Americans with Disabilities Act or persons who require translation services (free of charge) should contact Jon McClain, P.E., FDOT Project Manager, at (850) 415-9020 at least seven days prior to the hearing.



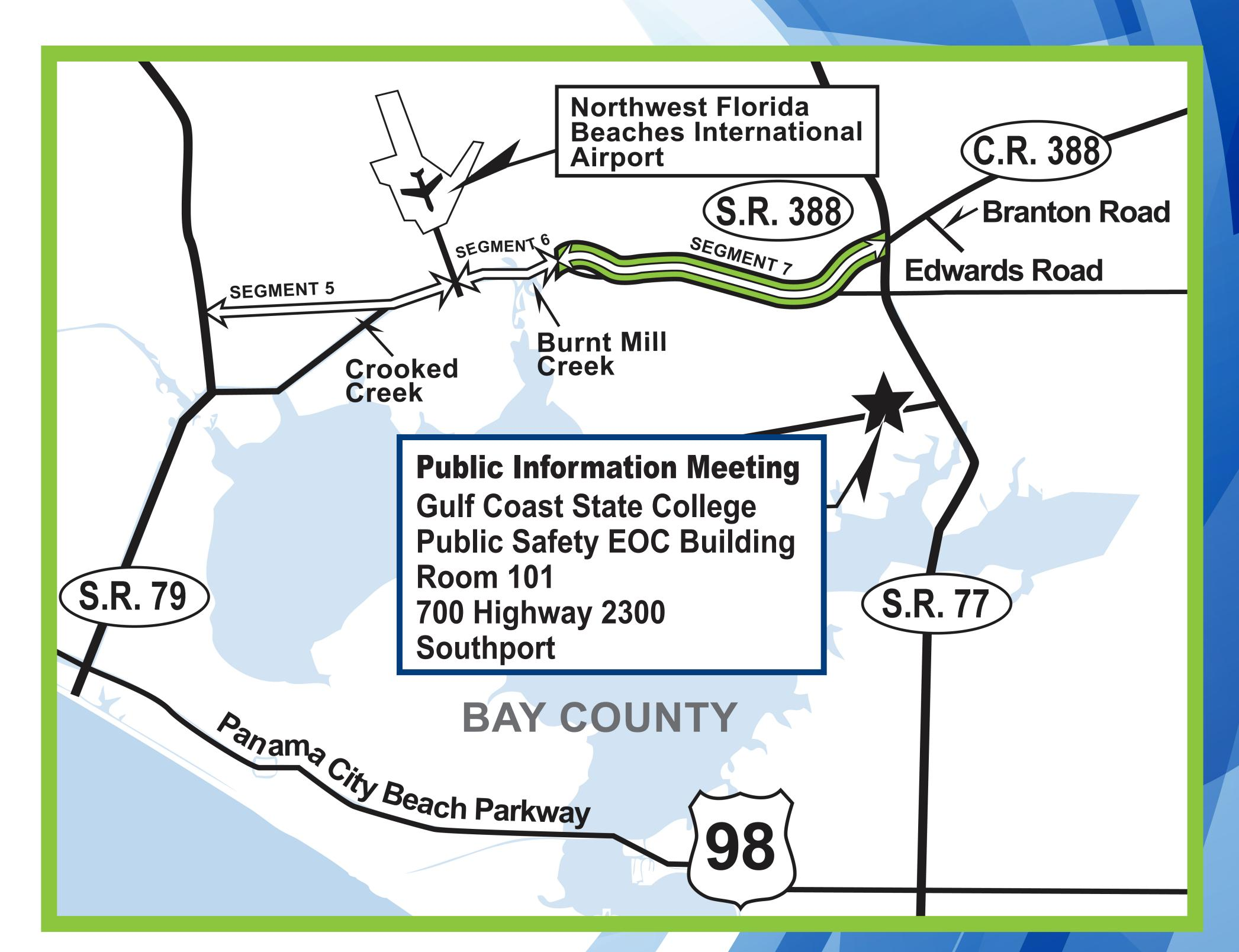
## Public Information Meeting

State Road (S.R.) 388 from east of Burnt Mill Creek to S.R. 77, Bay County

Tuesday, July 24, 2018

Gulf Coast State College
Public Safety EOC Building, Room 101
700 Highway 2300, Southport

5:30 p.m. – 6:30 p.m. CDT



Financial Project Identification Number: 424464-7-32-01

Public Information Meeting

State Road (S.R.) 333 from east of Burnt Mill Creek to S.R. 77, Bay County

**Tuesday, July 24, 2018** 

Gulf Coast State College
Public Safety EOC Building, Room 101
700 Highway 2300, Southport
5:30 p.m. – 6:30 p.m. CDT



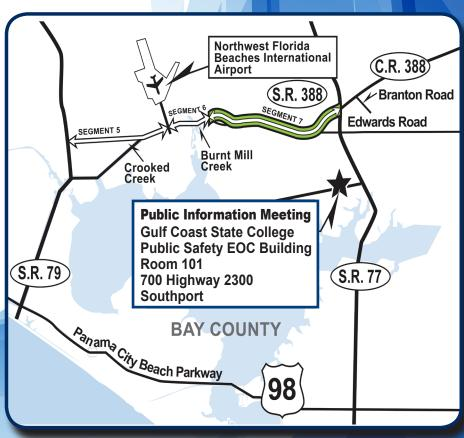
### PROJECT INFORMATION

The intent of this project is to widen and realign approximately six miles of S.R. 388 from east of Burnt Mill Creek to S.R. 77 from two to four lanes and will include a twelve-foot shared-use path along the south side. The intersection at S.R. 388 and S.R. 77 will be realigned to intersect at County Road 388. Right-of-way and construction are not funded in the current Florida Department of Transportation (FDOT) Five-Year Work Program.

### MEETING INFORMATION

This meeting is being held to provide information and to receive input concerning proposed improvements to the above-referenced project. There will be no formal presentation; however, maps, drawings, and other information will be on display and FDOT representatives will be available to explain proposed improvements, answer questions, and receive comments.

Those wishing to submit written comments/ questions may do so at the meeting, via email to jmcclain@hntb.com, or by U.S. Mail to Jon McClain, P.E., FDOT Project Manager, 777 Main Street, Building A, Chipley, Florida 32428. All comments must be postmarked no later than Friday, August 3, 2018, to become part of the official meeting document.



Financial Project Identification Number: 424464-7-32-01

### For More Information

Should you have questions regarding the project or the meeting, please contact:

### Jon McClain, P.E.

FDOT Project Manager Phone: (850) 415-9020 Email: jmcclain@hntb.com

### **Ian Satter**

**District Three Public Information Director** 

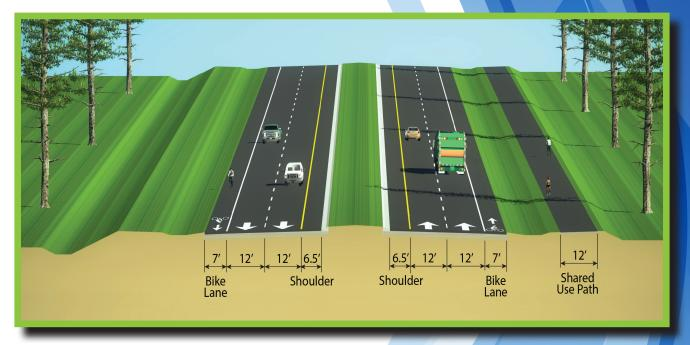
Phone: Toll-free (888) 638-0250, extension 1205

Email: ian.satter@dot.state.fl.us

The Florida Department of Transportation does not discriminate on the basis of race, color, national origin, age, sex, religion, disability, or family status. For questions or concerns, contact Alicia Brininger, District Three Title VI Coordinator, 1074 Highway 90, Chipley, Florida 32428, toll-free at (888) 638-0250, extension 1502, or via email at alicia.brininger@dot.state.fl.us.

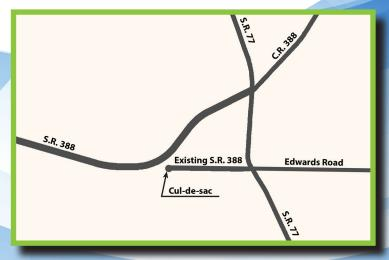
### State Road (S.R.) 388 from east of Burnt Mill Greek to S.R. 77, Bay County





### **Roadway Typical Section:**

- 12 foot travel lanes
- 7 foot bike lanes
- 12 foot shared-use path on the south





New cul-de-sac

**Existing S.R. 388** 







**Public Information Meeting** 

State Road (S.R.) 300 from east of Burnt MIII Greek to S.R. 777, Bay County

Tuesday, July 24, 2018
Gulf Coast State College
Public Safety EOC Building, Room 101
700 Highway 2300 Southport

700 Highway 2300, Southport 5:30 p.m. - 6:30 p.m. CDT

### PROJECT INFORMATION

The intent of this project is to widen and realign approximately six miles of S.R. 388 from east of Burnt Mill Creek to S.R. 77 from two to four lanes and will include a twelve-foot shared-use path along the south side. The intersection at S.R. 388 and S.R. 77 will be realigned to intersect at County Road 388. Right-of-way and construction are not funded in the current Florida Department of Transportation (FDOT) Five-Year Work Program.

### **MEETING INFORMATION**

This meeting is being held to provide information and to receive input concerning proposed improvements to the above-referenced project. There will be no formal presentation; however, maps, drawings, and other information will be on display and FDOT representatives will be available to explain proposed improvements, answer questions, and receive comments.

Those wishing to submit written comments/ questions may do so at the meeting, via email to jmcclain@hntb.com, or by U.S. Mail to Jon McClain, P.E., FDOT Project Manager, 777 Main Street, Building A, Chipley, Florida 32428. All comments must be postmarked no later than Friday, August 3, 2018, to become part of the official meeting document.

### **For More Information**

Should you have questions regarding the project or the meeting, please contact:

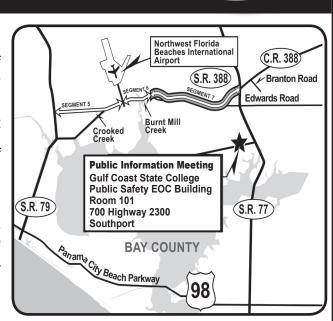
### Jon McClain, P.E. FDOT Project Manager

Phone: (850) 415-9020 Email: jmcclain@hntb.com

### **Ian Satter**

District Three Public Information Director Phone: Toll-free (888) 638-0250, extension 1205

Email: ian.satter@dot.state.fl.us



Financial Project Identification Number: 424464-7-32-01



Follow Us On Twitter @MyFDOT\_NWFL



Like Us On Facebook www.facebook.com/MyFDOTNWFL



www.nwflroads.com

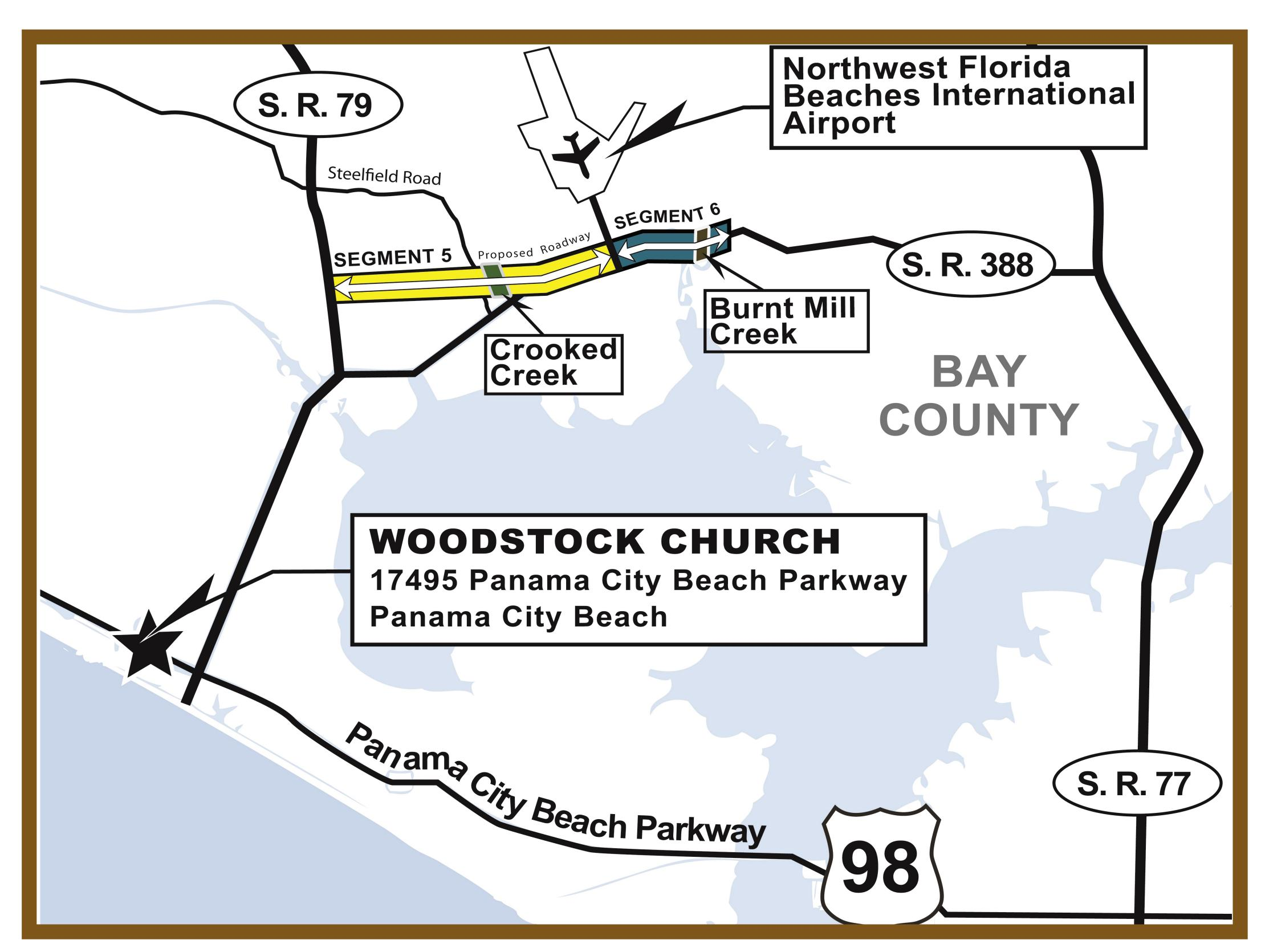
The Florida Department of Transportation does not discriminate on the basis of race, color, national origin, age, sex, religion, disability, or family status. For questions or concerns, contact Alicia Brininger, District Three Title VI Coordinator, 1074 Highway 90, Chipley, Florida 32428, toll-free at (888) 638-0250, extension 1502, or via email at alicia.brininger@dot.state.fl.us.



## Public Information Meeting

State Road (S.R.) 388 from S.R. 79 to east of Burnt Mill Creek, Bay County

Tuesday, June 27, 2017 5:30 p.m. – 6:30 p.m. CDT



Financial Project Identification Numbers: 424464-5-32-01 and 424464-6-32-01

### SECOND PUBLIC INFORMATION MEETING

State Road (S.R.) 388 from S.R. 79 to east of Burnt Mill Creek, Bay County

Tuesday
June 27, 2017
5:30 p.m. – 6:30 p.m. CDT
Woodstock Church

17495 Panama City Beach Parkway, Panama City Beach

### **Project Information**

The intent of these projects is to widen just over six miles of State Road (S.R.) 388 from two to four lanes with a twelve foot shared-use path on the south and construct drainage improvements. Segment 5 is funded for right-of-way acquisition and construction. Segment 6 is not funded for right-of-way or construction in the current Florida Department of Transportation (FDOT) Five-Year Work Program.

### Segment 5: from S.R. 79 to Northwest Florida Beaches International Airport unique features include:

- Four miles
- Multi-lane roundabout at the entrance to Northwest Florida Beaches International Airport
- Four-lane bridge over Crooked Creek
- Dedicated wildlife crossing under the bridge
- Improved signalized intersection at S.R. 79
- Bids for construction will be received fall 2018

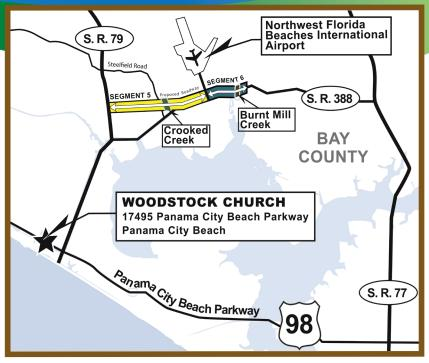
### Segment 6: from Northwest Florida Beaches International Airport to east of Burnt Mill Creek unique features include:

- Two miles
- Remove existing causeway and build a four-lane bridge over Burnt Mill Creek
- Dedicated wildlife crossing under the bridge

### **Meeting Information**

This meeting is being held to provide information and to receive input concerning proposed improvements to the above referenced projects. There will be no formal presentation; however, FDOT representatives will be available to discuss proposed improvements, answer questions, and receive comments.

Those wishing to submit written comments/questions may do so at the meeting, via email to jmcclain@hntb.com, or by U.S. Mail to Jon McClain, P.E., FDOT Project Manager, 777 Main Street, Building A, Chipley, Florida 32428. All comments must be postmarked no later than Friday, July 7, 2017, to become part of the official meeting document.



Financial Project Identification Numbers: 424464-5-32-01 and 424464-6-32-01

### **For More Information**

Should you have questions regarding the projects or the meeting, please contact:

### Jon McClain, P.E.

FDOT Project Manager Phone: (850) 415-9020 Email: jmcclain@hntb.com

### **Ian Satter**

District Three Public Information Director

Phone: Toll-free (888) 638-0250,

extension 1205

Email: ian.satter@dot.state.fl.us

The Florida Department of Transportation does not discriminate on the basis of race, color, national origin, age, sex, religion, disability, or family status. For questions or concerns, contact John Smith, District Three Title VI Coordinator, 1074 Highway 90, Chipley, Florida 32428, toll-free at (888) 638-0250, extension 1520, or via email john.smith@dot.state.fl.us.

### State Road (S.R.) 388 from S.R. 79 to east of Burnt Mill Creek, Bay County

### **Typical Sections**



### **Roadway Typical Section:**

- 12 foot travel lanes
- Bike lanes
- 12 foot shared-use path on the south



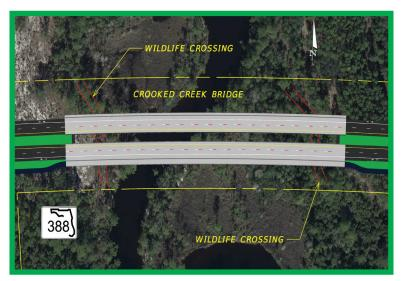
New multi-lane airport entrance roundabout





### **Crooked Creek and Burnt Mill Creek Bridges Typical Section:**

- 12 foot travel lanes
- 12 foot shared-use path on the south side
- Barrier wall between travel lanes and shared-use path



Wildlife crossing at Crooked Creek Bridge







### **SECOND PUBLIC INFORMATION MEETING**

State Road (S.R.) 388 from S.R. 79 to east of Burnt Mill Creek, Bay County

### Tuesday June 27, 2017 5:30 p.m. – 6:30 p.m. CDT

Woodstock Church 17495 Panama City Beach Parkway Panama City Beach

### **Project Information**

The intent of these projects is to widen just over six miles of State Road (S.R.) 388 from two to four lanes with a twelve foot shared-use path on the south and construct drainage improvements. Segment 5 is funded for right-of-way acquisition and construction. Segment 6 is not funded for right-of-way or construction in the current Florida Department of Transportation (FDOT) Five-Year Work Program.

### Segment 5: from S.R. 79 to Northwest Florida Beaches International Airport unique features include:

- Four miles
- Multi-lane roundabout at the entrance to Northwest Florida Beaches International Airport
- Four-lane bridge over Crooked Creek
- · Dedicated wildlife crossing under the bridge
- Improved signalized intersection at S.R. 79
- Bids for construction will be received fall 2018

### Segment 6: from Northwest Florida Beaches International Airport to east of Burnt Mill Creek unique features include:

- Two miles
- Remove existing causeway and build a four-lane bridge over Burnt Mill Creek
- Dedicated wildlife crossing under the bridge

## SEGMENT 5 S.R. 79 Is Northwest Florida Beaches International Airport SEGMENT 5 S.R. 78 Is Northwest Florida Beaches International Airport SEGMENT 5 SEGMEN

Financial Project Identification Numbers: 424464-5-32-01 and 424464-6-32-01

### **Meeting Information**

This meeting is being held to provide information and to receive input concerning proposed improvements to the above referenced project. There will be no formal presentation; however, Florida Department of Transportation (FDOT) representatives will be available to discuss proposed improvements, answer questions, and receive comments.

Those wishing to submit written comments/questions may do so at the meeting, via email to jmcclain@hntb.com, or by U.S. Mail to Jon McClain, P.E., FDOT Project Manager, 777 Main Street, Building A, Chipley, Florida 32428.

All comments must be postmarked no later than Friday, July 7, 2017, to become part of the official meeting document.



NWFLRoads.com



Follow us on Twitter @MyFDOT\_NWFL



Like us on Facebook at www.facebook.com/MyFDOTNWFL

### For More Information

Should you have questions regarding the projects or the meeting, please contact:

### Jon McClain, P.E.

FDOT Project Manager Phone: (850) 415-9020 Email: jmcclain@hntb.com

### Ian Satter

District Three Public Information Director Phone: Toll-free (888) 638-0250, ext. 1205

Email: ian.satter@dot.state.fl.us

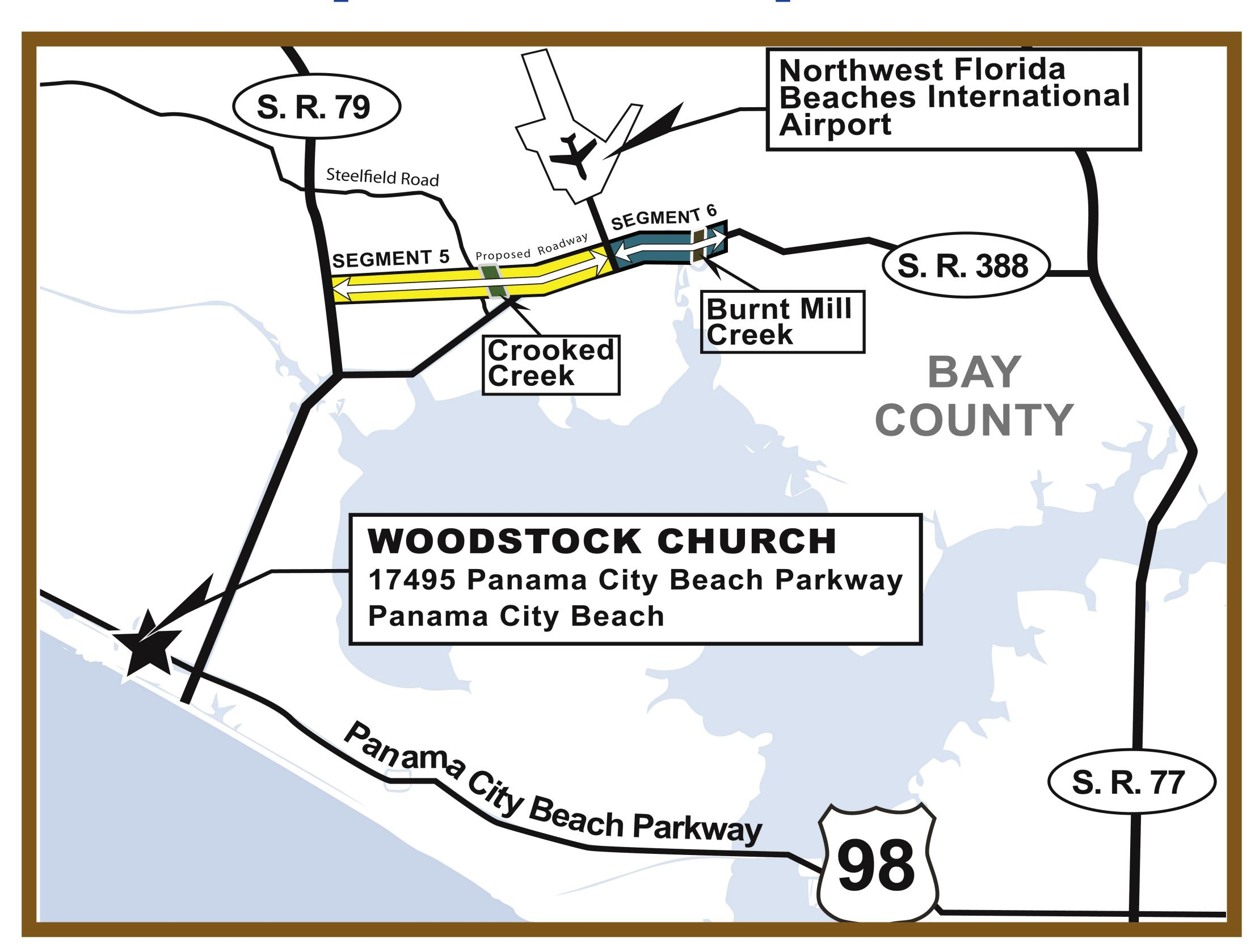
The Florida Department of Transportation does not discriminate on the basis of race, color, national origin, age, sex, religion, disability, or family status. For questions or concerns, contact John Smith, District Three Title VI Coordinator, 1074 Highway 90, Chipley, FL 32428, toll-free at (888) 638-0250, extension 1520, or via email to john.smith@dot.state.fl.us. Persons who require special accommodations under the Americans with Disabilities Act or persons who require translation services (free of charge) should contact the FDOT Project Manager, Jon McClain, P.E., (850) 415-9020 at least seven days prior to the meeting.



## Public Information Meeting

State Road (S.R.) 388 from S.R. 79 to east of Burnt Mill Creek, Bay County

Thursday, November 3, 2016 5:30 p.m. – 6:30 p.m. CDT



Financial Project Identification Numbers: 424464-5-32-01 and 424464-6-32-01



### **PUBLIC INFORMATION MEETING**

State Road (S.R.) 388 from S.R. 79 to east of Burnt Mill Creek, Bay County

Thursday,
November 3, 2016
5:30 p.m. – 6:30 p.m. CDT
Woodstock Church

17495 Panama City Beach Parkway, Panama City Beach

### **Project Information**

The intent of these projects is to widen just over six miles of State Road (S.R.) 388 from two to four lanes with a twelve foot shared-use path on the south and construct drainage improvements. Segment 5 is funded for right-of-way acquisition and construction. Segment 6 is not funded for right-of-way or construction in the current Florida Department of Transportation (FDOT) Five-Year Work Program.

### Segment 5: from S.R. 79 to Northwest Florida Beaches International Airport unique features include:

- Four miles
- Multi-lane roundabout at the entrance to Northwest Florida Beaches International Airport
- Four-lane bridge over Crooked Creek
- Dedicated wildlife crossing under the bridge
- Improved signalized intersection at S.R. 79
- Bids for construction will be received fall 2020

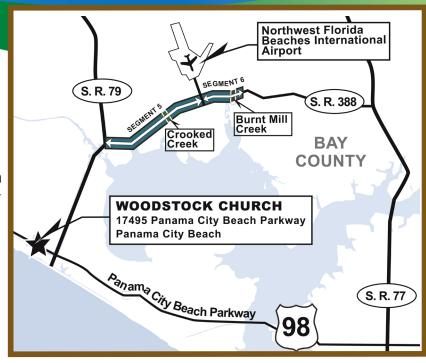
### Segment 6: from Northwest Florida Beaches International Airport to east of Burnt Mill Creek unique features include:

- Two miles
- Remove existing causeway and build a four-lane bridge over Burnt Mill Creek
- Dedicated wildlife crossing under the bridge

### **Meeting Information**

This meeting is being held to provide information and to receive input concerning proposed improvements to the above referenced projects. There will be no formal presentation; however,FDOT representatives will be available to discuss proposed improvements, answer questions, and receive comments.

Those wishing to submit written comments/questions may do so at the meeting,via email to jmcclain@hntb.com, or by U.S. Mail to Jon McClain, P.E., FDOT General Consultant Project Manager, 777 Main Street, Building A, Chipley, Florida 32428. All comments must be postmarked no later than Monday, November 14, 2016, to become part of the official meeting document.



Financial Project Identification Numbers: 424464-5-32-01 and 424464-6-32-01

### For More Information

Should you have questions regarding the projects or the meeting, please contact:

### Jon McClain, P.E.

FDOT General Consultant Project Manager Phone: (850) 415-9020

Email: jmcclain@hntb.com

### **Ian Satter**

District Three Public Information Director

Phone: Toll-free (888) 638-0250,


extension 1205

Email: ian.satter@dot.state.fl.us

The Florida Department of Transportation does not discriminate on the basis of race, color, national origin, age, sex, religion, disability, or family status. For questions or concerns, contact John Smith, District Three Title VI Coordinator, 1074 Highway 90, Chipley, Florida 32428, toll-free at (888) 638-0250, extension 1520, or via email john.smith@dot.state.fl.us.

### State Road (S.R.) 388 from S.R. 79 to east of Burnt Mill Creek, Bay County

### **Typical Sections**



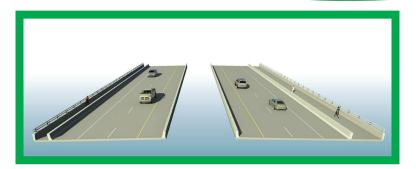
### **Roadway Typical Section:**

- 12 foot travel lanes
- Bike lanes
- 12 foot shared-use path on the south



Location of the new multi-lane airport entrance roundabout.





### **Crooked Creek and Burnt Mill Creek Bridges Typical Section:**

- 12 foot travel lanes
- 12 foot shared-use path on the south side
- Barrier wall between travel lanes and shared-use path



Burnt Mill Creek Bridge location.



### **PUBLIC INFORMATION MEETING**

State Road (S.R.) 388 from S.R. 79 to east of Burnt Mill Creek, Bay County

### Thursday, November 3, 2016 5:30 p.m. - 6:30 p.m. CDT

Woodstock Church 17495 Panama City Beach Parkway Panama City Beach

### **Project Information**

The intent of these projects is to widen just over six miles of State Road (S.R.) 388 from two to four lanes with a twelve foot shared-use path on the south and construct drainage improvements. Segment 5 is funded for right-of-way acquisition and construction. Segment 6 is not funded for right-of-way or construction in the current Florida Department of Transportation (FDOT) Five-Year Work Program.

### Segment 5: from S.R. 79 to Northwest Florida Beaches International Airport unique features include:

- Four miles
- Multi-lane roundabout at the entrance to Northwest Florida Beaches International Airport
- Four-lane bridge over Crooked Creek
- · Dedicated wildlife crossing under the bridge
- Improved signalized intersection at S.R. 79
- Bids for construction will be received fall 2020

### Segment 6: from Northwest Florida **Beaches International Airport to east of Burnt Mill Creek unique features include:**

- Two miles
- · Remove existing causeway and build a four-lane bridge over Burnt Mill Creek
- · Dedicated wildlife crossing under the bridge

### Northwest Florida Beaches International Airport S. R. 79 SEGMENT 5 S.R. 79 to Northwes Florida Beaches International Airport S. R. 388 SEGMENT 6 Northwest Florida Beaches International Airport to east of Burnt Mill Creek BAY COUNTY **WOODSTOCK CHURCH** 17495 Panama City Beach Parkway Panama City Beach Onama City Beach Parkwa

**Financial Project Identification Numbers:** 424464-5-32-01 and 424464-6-32-01

S. R. 77

### **Meeting Information**

This meeting is being held to provide information and to receive input concerning proposed improvements to the above referenced project. There will be no formal presentation; however, Florida Department of Transportation (FDOT) representatives will be available to discuss proposed improvements, answer questions, and receive comments.

Those wishing to submit written comments/questions may do so at the meeting, via email to imcclain@hntb.com, or by U.S. Mail to Jon McClain, P.E., FDOT General Consultant Project Manager, 777 Main Street, Building A, Chipley, Florida 32428. All comments must be postmarked no later than Monday, November 14, 2016, to become part of the official meeting document.



Follow us on Twitter @MyFDOT NWFL



Like us on Facebook at www.facebook.com/MyFDOTNWFL

### For More Information

Should you have questions regarding the projects or the meeting, please contact:

### Jon McClain, P.E.

FDOT General Consultant Project Manager Phone: (850) 415-9020

Email: jmcclain@hntb.com

### Ian Satter

District Three Public Information Director Phone: Toll-free (888) 638-0250, ext. 1205

Email: ian.satter@dot.state.fl.us

The Florida Department of Transportation does not discriminate on the basis of race, color, national origin, age, sex, religion, disability, or family status. For questions or concerns, contact John Smith, District Three Title VI Coordinator, 1074 Highway 90, Chipley, FL 32428, toll-free at (888) 638-0250, extension 1520, or via email to john.smith@dot.state.fl.us. Persons who require special accommodations under the Americans with Disabilities Act or persons who require translation services (free of charge) should contact the FDOT General Consultant Project Manager, Jon McClain, P.E., (850) 415-9020 at least seven days prior to the meeting.